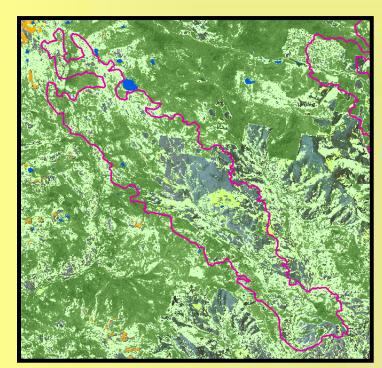
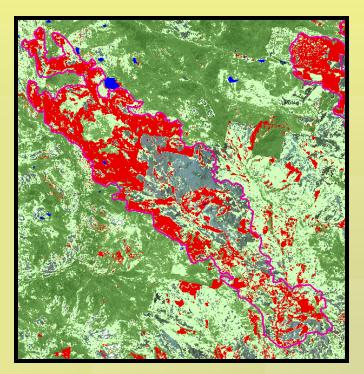
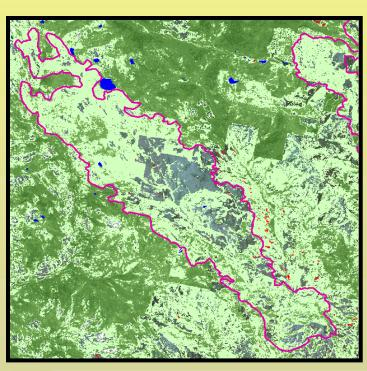
Example of Change in a LANDFIRE Refresh 2008 [1.1.0] Product Reflecting an Incorporated Disturbance







LF 2001 Existing Vegetation Cover +

Burn Severity from MTBS

= LF 2008 Existing Vegetation Cover

Notes

- The pink lines near the center of the images show the boundary of the 2003 Mineral-Primm Fire near Missoula, Montana
- Darker green tones in indicate higher tree cover, lighter green tones indicate lower tree cover—all other tones represent nonforest classes
- MTBS = Monitoring Trends in Burn Severity [U.S. Geological Survey and U.S. Forest Service]